

Figure 8.7



Refer to this map whenever there is a request for a rezoning.

20-Year Potential Land Use Town of Sherman 2026






(Amended 1/6/2015)

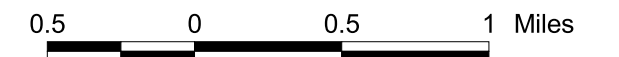
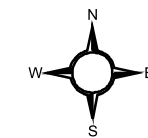
Sheboygan County, WI

LEGEND

-  Current village limits
-  Areas subject to annexation petition by landowner

2026 Potential Land Use

-  **Hamlet** (Small lots with a mix of Residential, Commercial, and Light Industrial; supported by appropriate Recreation, Transportation, Utilities, and Institutional.)
-  **Highway** (Large or small Commercial, Industrial, Residential, and Institutional; supported by appropriate Recreational, Trans, Utilities, and Institutional.)
-  **Village Border** (Small to medium lot Residential, Commercial, Industrial, and Institutional; supported by appropriate Recreational, Transportation, and Utilities.)
-  **Rural** (Agricultural, Rural Residential, Natural Areas; supported by appropriate Recreational, Transportation, Utilities, and Institutional.)
-  **Farmland Preservation Area** (Agricultural, Ag Business, Farm Residences, Natural Areas; supported by appropriate Transportation and Utilities.)



Prepared for the Town of Sherman by the Sheboygan County UW-Extension, 1/7/15